

Teindland Wind Farm

Viewpoint 6 Earth Pillars Viewpoint

Existing View


This informal viewpoint looks out from a small clearing in the woodland on steeply rising valley sides above the River Spey. Views in all directions except to the west and southwest are contained by nearby rising ground and woodland. Looking out over the River Spey, the forested valley side can be seen rising to form the skyline beyond open farmland and trees interspersed with farms and rural homes within the valley. Pylons and overhead lines cross the view nearby and extend across the valley to the west.

Predicted Change

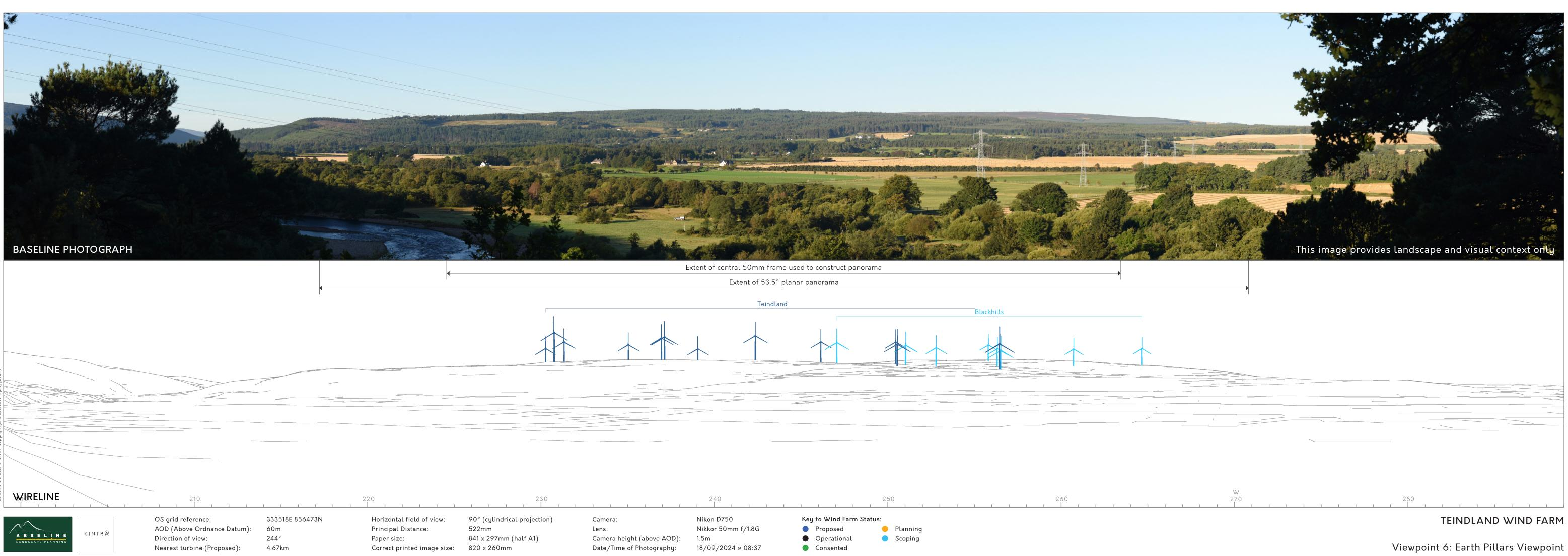
The proposed turbines would be seen set along the forested skyline looking across the valley and would appear of a similar scale to the pylons crossing the valley in the middle ground. This viewpoint is not likely to be visited at night.

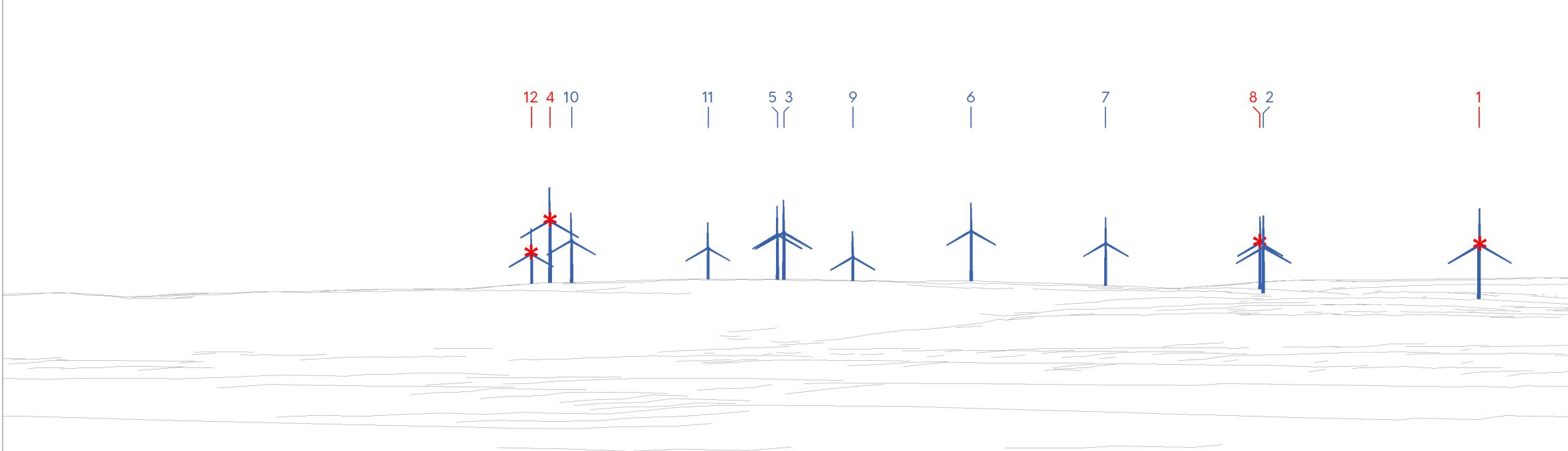
Cumulative

Wind farms in planning would not be visible from this location.









WIRELINE



OS grid reference: AOD (Above Ordnance Datum): Direction of view: Nearest turbine (Proposed):

333518E 856473N

60m

244°

4.67km

Horizontal field of view: Principal Distance: Paper size: Correct printed image size: 820 x 260mm

53.5° (planar projection) 812.5mm 841 x 297mm (half A1)

View flat at a comfortable arm's length. If viewing this image on a screen, enlarge to full screen height

TEINDLAND WIND FARM

Viewpoint 6: Earth Pillars Viewpoint





OS grid reference: AOD (Above Ordnance Datum): 60m Direction of view: Nearest turbine (Proposed):

333518E 856473N 244° 4.67km

Horizontal field of view: Principal Distance: Paper size: Correct printed image size: 820 x 260mm

53.5° (planar projection) 812.5mm 841 x 297mm (half A1)

Camera: Lens: Camera height (above AOD): Date/Time of Photography:

Nikon D750 Nikkor 50mm f/1.8G 1.5m 18/09/2024 e 08:37

TEINDLAND WIND FARM

Viewpoint 6: Earth Pillars Viewpoint